## Do you like *GADGETS*?



### Do you like *EXPLORING*?



Try finding our three geocaches that are hidden in Grasslands National Park's West Block!

Use a GPS to find the hiding spot. When you get to each geocache make sure to complete the activities. You'll learn so much to share with your friends and family!


# **Congratulations!**

You found them all! Good work! Once you have found all the caches, you can bring your completed booklet back to the Visitor Centre to collect a PRIZE!



Remember to take only pictures and leave only footprints so other kids can see the same neat things as you!

# Geocaching For Kids! West Block







UTM: Easting 317,100; Northing 5,447,181


Use the SECRET CODE found in the geocache to decode this message by filling in the blanks.





UTM Easting 317,206; Northing 5,447,662

Use the information in the geocache to match the grass to the picture that best describes it. Then write the proper Name for the grass on the line.






Crossword Jumble!

UTM Easting: 316,523; Northing 5,447,578

Can you complete this crossword using the information in the geocache?



### Down:

The First
Nations people
that moved to
follow their food source.
Type of dried meat that
could be stored over the
winter.
A sharp rock tool, used for
hunting.
Important material that
covered tipis and made warm
clothes.
Rock piles
created to direct bison.

#### Across:

 3. The houses of First Nations people from this area.
7. Red rocks that gained their colour by being heated in a fire.

# **GREAT DETECTIVE WORK!**